Lot 3 92 SP316690 RP72156 SP316690 CP Pad RL 32.0 "Ashford Land" CTS SP316692 87°46'25' *Emt A* 27.5 SP316690 Pad RL 31·5 211' AO' Emt B 2.366 SP316690 496 m² CP "Ashford Principal" CTS SP316691 Pad RL 30-9 LOCALITY SP316692 SCALE 1:7500 101 SOUTH SP155725 STREE PINE ASHMORE ROAD 900 SP31669 DUNDIBLE STREE 101 101 SP155725 SP155725 **LEGEND** Notes: 1. Drawn to Scale on A4 sheet. 2. All levels are in metres on Australian Height Datum as determined by Approximate Cut Area Approximate Fill Area PSM106537, RL 29.906m AHD. 3. Existing Contour (interval 0.2m) based on civil drawing 17BNE-0071 C200 Rev A. --24 — Existing Contours – Desian Contours 4. All dimensions and areas are subject to final survey and approval by BCC. 5. This plan has been prepared for disclosure under the Body Corporate & Community Contours (interval 0.2m) based on the Management Act 1997 Australian Height Datum (AHD) as shown on 6. This plan was prepared for Mirvac Queensland Pty Ltd for the purposes of engineering plan 17BNE-0071 C200 Rev A accompanying a sales contract and must not be used for any other purpose. 7. This plan shows details of Proposed Lot 3 on proposal plan 135143-5 Rev N which provided by Premise. H=0.77m accompanied the Subdivision Application to Brisbane City Council. Denotes retaining wall average height 8. The compaction of earth fill will be undertaken as advised by Premise and in accordance with the requirements of the Australian Standard AS3798-2007-Level 1. Denotes depth of fill 1.0 ● Scale 1:300 Revision B - Survey Issue 24/10/2019 (JEW) Sheet 1 of 20 0m 10 15 20 25

b BENNETT+BENNETT

PO Box 5021, GCMC QLD 9726 Ph: (97) 5631 8000 mail@bennettandbennett.com.au

Surveying, Town Planning & Spatial Services
GOLD COAST | BRISBANE | SUNSHINE COAST | IPSWICH

www.bennettandbennett.com.au

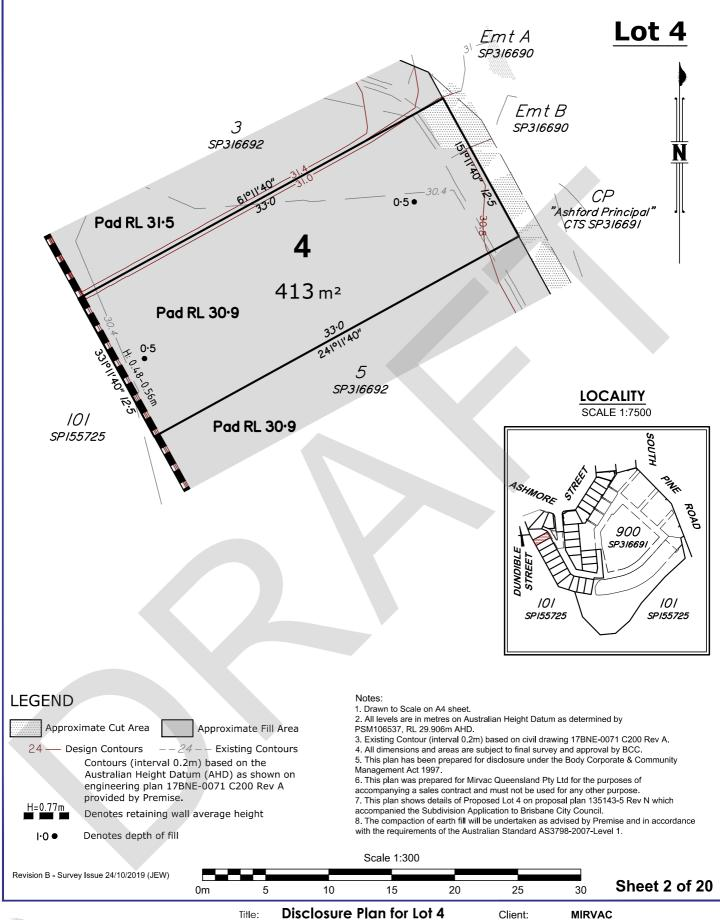
Disclosure Plan for Lot 3 on SP316692

Title:

Ashmore Street, Everton Park Being Part of Lot 901 on SP316691

This is a disclosure plan, the final plan may be subject to change. The proposed lots have not been defined on site, and B.B.H. Ply Ltd Cadastral Surveyor accepts no responsibility for any amendments to location, areas, or shape that may occur during the development process. This plan has been prepared for the purpose of identifying the approximate location and size of registrable interests, and has been derived from information supplied by others. Lot dimensions may vary up to 1% and lot areas may vary by up to 2.0%. Contours, depths and retaining wall heights may vary by up to 0.5m. Lengths and shapes of retaining walls may vary during construction. This note is an integral part of this plan and no part of the plan may be reproduced without this note.

	10/10/2019 191518.project	Scale:	1:300
Date Created: 1	10/10/2019	Scale:	1:300
Surveyed By:		Approved:	BWM
Local Gov: E	всс	Prepared By:	DJL
Locality: E	EVERTON PAR	RK	



PO Box 5021, GCMC QLD 9726 Ph: (07) 5631 8000 mail@bennettandbennett.com.au

Surveying, Town Planning & Spatial Services GOLD COAST | BRISBANE | SUNSHINE COAST | IPSWICH

www.bennettandbennett.com.au

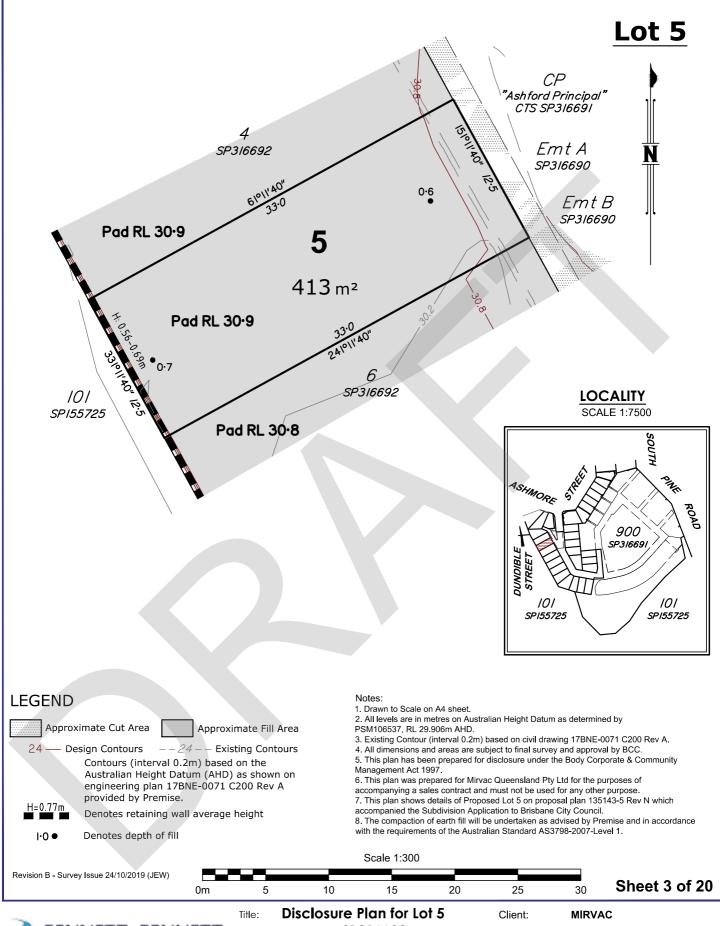
Disclosure Plan for Lot 4 on SP316692

Ashmore Street, Everton Park Being Part of Lot 901 on SP316691

This is a disclosure plan, the final plan may be subject to change. The proposed lots have not been defined on site, and B.B.H. Ply Ltd Cadastral Surveyor accepts no responsibility for any amendments to location, areas, or shape that may occur during the development process. This plan has been prepared for the purpose of identifying the approximate location and size of registrable interests, and has been derived from information supplied by others. Lot dimensions may vary up to 1% and lot areas may vary by up to 2.0%. Contours, depths and retaining wall heights may vary by up to 0.5m. Lengths and shapes of retaining walls may vary during construction. This note is an integral part of this plan and no part of the plan may be reproduced without this note.

MIRVAC

191518_004_DIS		
project		
019 Scale: 1:300		
Approved: BWM		
Prepared By: DJL		
EVERTON PARK		
T		



PO Box 5021, GCMC QLD 9726 Ph: (07) 5631 8000 mail@bennettandbennett.com.au

Surveying, Town Planning & Spatial Services GOLD COAST | BRISBANE | SUNSHINE COAST | IPSWICH

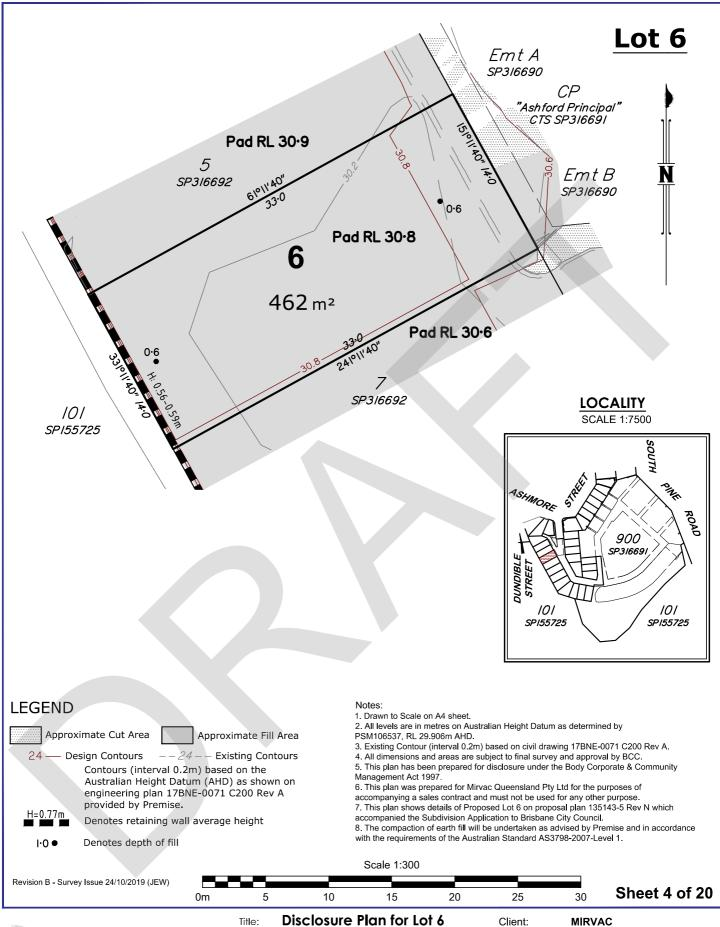
www.bennettandbennett.com.au

on SP316692

Ashmore Street, Everton Park Being Part of Lot 901 on SP316691

This is a disclosure plan, the final plan may be subject to change. The proposed lots have not been defined on site, and B.B.H. Ply Ltd Cadastral Surveyor accepts no responsibility for any amendments to location, areas, or shape that may occur during the development process. This plan has been prepared for the purpose of identifying the approximate location and size of registrable interests, and has been derived from information supplied by others. Lot dimensions may vary up to 1% and lot areas may vary by up to 2.0%. Contours, depths and retaining wall heights may vary by up to 0.5m. Lengths and shapes of retaining walls may vary during construction. This note is an integral part of this plan and no part of the plan may be reproduced without this note.

Comp File:	10/10/2019 191518.project	Scale:	1:300
Date Created.	10/10/2019	Scale:	1:300
Date Created:	10/10/0010	01	1,200
Surveyed By:		Approved:	BWM
Local Gov:	BCC	Prepared By:	DJL
Locality:	EVERTON PARK		



PO Box 5021, GCMC QLD 9726 Ph: (07) 5631 8000 mail@bennettandbennett.com.au

Surveying, Town Planning & Spatial Services GOLD COAST | BRISBANE | SUNSHINE COAST | IPSWICH

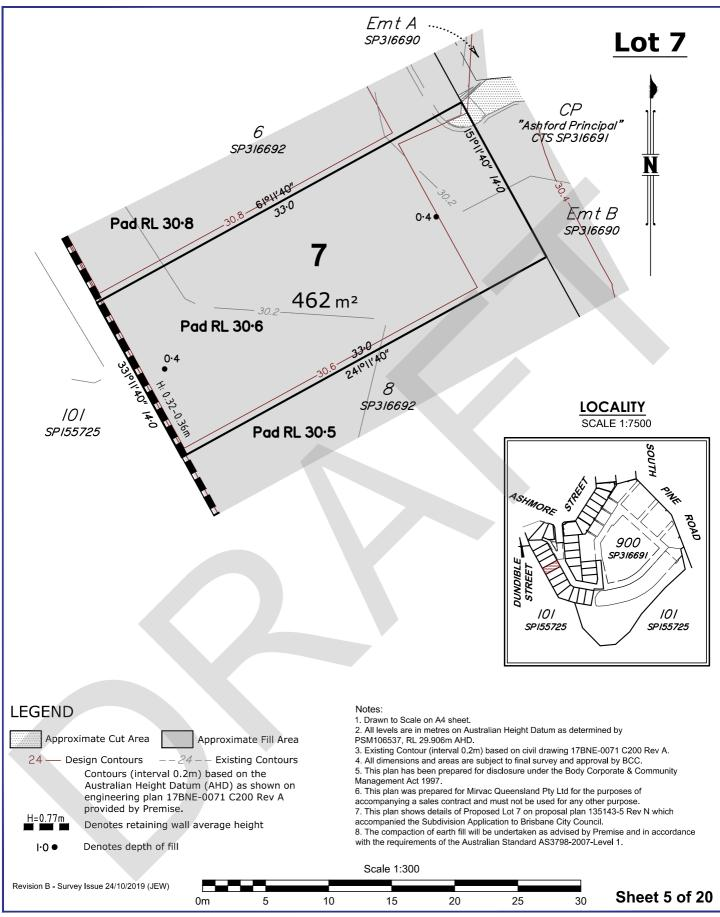
www.bennettandbennett.com.au

Disclosure Plan for Lot 6 on SP316692

Ashmore Street, Everton Park Being Part of Lot 901 on SP316691

This is a disclosure plan, the final plan may be subject to change. The proposed lots have not been defined on site, and B.B.H. Ply Ltd Cadastral Surveyor accepts no responsibility for any amendments to location, areas, or shape that may occur during the development process. This plan has been prepared for the purpose of identifying the approximate location and size of registrable interests, and has been derived from information supplied by others. Lot dimensions may vary up to 1% and lot areas may vary by up to 2.0%. Contours, depths and retaining wall heights may vary by up to 0.5m. Lengths and shapes of retaining walls may vary during construction. This note is an integral part of this plan and no part of the plan may be reproduced without this note.

Local Gov: BCC Surveyed By: Date Created: 10/10/2 Comp File: 191518	.project
Surveyed By:	
	:019 Scale: 1:300
Local Gov: BCC	Approved: BWM
	Prepared By: DJL
Locality: EVERT	ON PARK



PO Box 5021, GCMC QLD 9726 Ph: (07) 5631 8000 mail@bennettandbennett.com.au

Surveying, Town Planning & Spatial Services GOLD COAST | BRISBANE | SUNSHINE COAST | IPSWICH

www.bennettandbennett.com.au

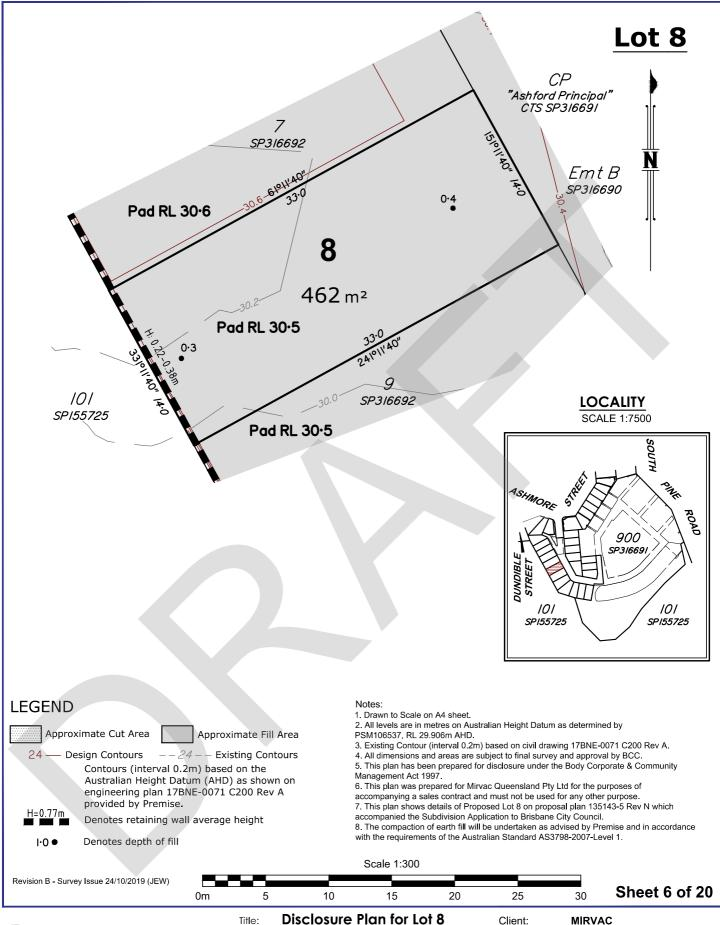
Disclosure Plan for Lot 7 on SP316692

Title:

Ashmore Street, Everton Park Being Part of Lot 901 on SP316691

This is a disclosure plan, the final plan may be subject to change. The proposed lots have not been defined on site, and B.B.H. Ply Ltd Cadastral Surveyor accepts no responsibility for any amendments to location, areas, or shape that may occur during the development process. This plan has been prepared for the purpose of identifying the approximate location and size of registrable interests, and has been derived from information supplied by others. Lot dimensions may vary up to 1% and lot areas may vary by up to 2.0%. Contours, depths and retaining wall heights may vary by up to 0.5m. Lengths and shapes of retaining walls may vary during construction. This note is an integral part of this plan and no part of the plan may be reproduced without this note.

	191518 00		
Comp File:	191518.proje	ct	
Date Created:	10/10/2019	Scale:	1:300
Surveyed By:		Approved:	BWM
Local Gov:	BCC	Prepared By:	DJL
Locality:	EVERTON PARK		



PO Box 5021, GCMC QLD 9726 Ph: (07) 5631 8000 mail@bennettandbennett.com.au

Surveying, Town Planning & Spatial Services GOLD COAST | BRISBANE | SUNSHINE COAST | IPSWICH

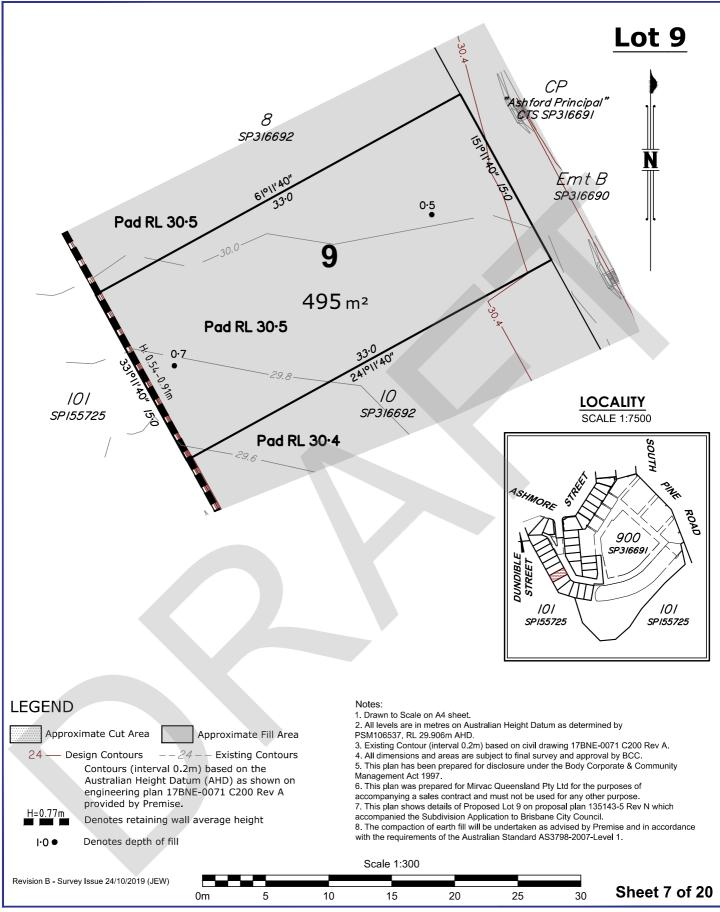
www.bennettandbennett.com.au

Disclosure Plan for Lot 8 on SP316692

Ashmore Street, Everton Park Being Part of Lot 901 on SP316691

This is a disclosure plan, the final plan may be subject to change. The proposed lots have not been defined on site, and B.B.H. Ply Ltd Cadastral Surveyor accepts no responsibility for any amendments to location, areas, or shape that may occur during the development process. This plan has been prepared for the purpose of identifying the approximate location and size of registrable interests, and has been derived from information supplied by others. Lot dimensions may vary up to 1% and lot areas may vary by up to 2.0%. Contours, depths and retaining wall heights may vary by up to 0.5m. Lengths and shapes of retaining walls may vary during construction. This note is an integral part of this plan and no part of the plan may be reproduced without this note.

	Prepared By: DJL Approved: BWM 0/2019 Scale: 1:300 518.project
Surveyed By:	Approved: BWM
	110000000000000000000000000000000000000
Local Gov: BCC	Prepared By: DJL
Locality: EVEF	RTON PARK



NEWNETT+BENNETT

PO Bex 5021, GCMC QLD 9726 Ph: (97) 5631 6000 mail@bennettandbennett.com.au

Surveying, Town Planning & Spatial Services
GOLD COAST | BRISBANE | BUNSHINE COAST | IPSWICH

www.bennettandbennett.com.au

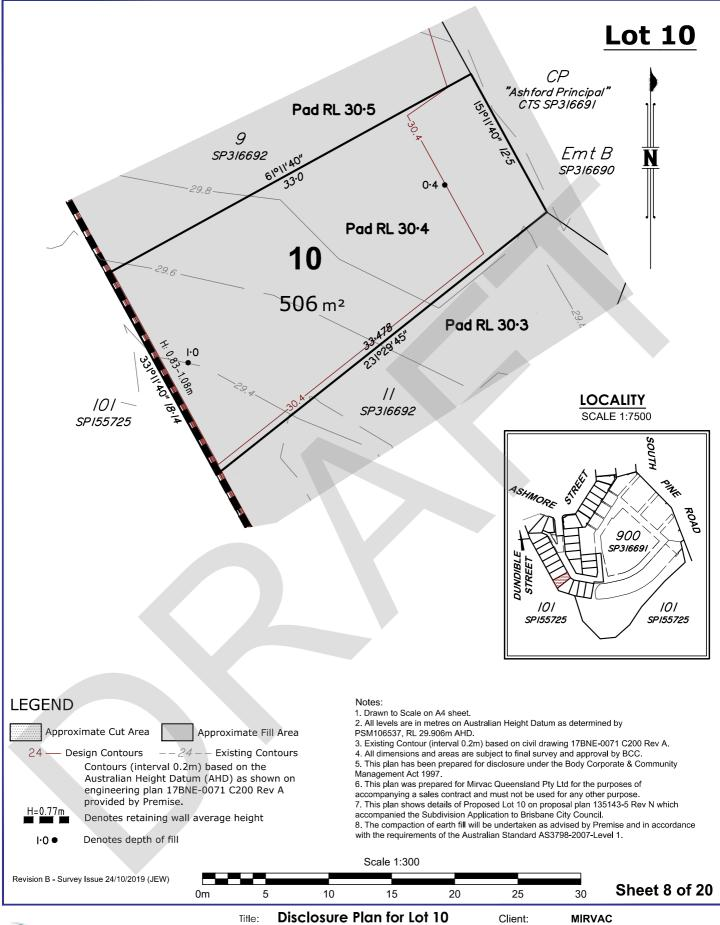
Disclosure Plan for Lot 9 on SP316692

Title:

Ashmore Street, Everton Park Being Part of Lot 901 on SP316691

This is a disclosure plan, the final plan may be subject to change. The proposed lots have not been defined on site, and B.B.H. Ply Ltd Cadastral Surveyor accepts no responsibility for any amendments to location, areas, or shape that may occur during the development process. This plan has been prepared for the purpose of identifying the approximate location and size of registrable interests, and has been derived from information supplied by others. Lot dimensions may vary up to 1% and lot areas may vary by up to 2.0%. Contours, depths and retaining wall heights may vary by up to 0.5m. Lengths and shapes of retaining walls may vary during construction. This note is an integral part of this plan and no part of the plan may be reproduced without this note.

Plan No:	191518 00	4 DIS	
Comp File:	191518.proje	ct	
Date Created:	10/10/2019	Scale:	1:300
Surveyed By:		Approved:	BWM
Local Gov:	BCC	Prepared By:	DJL
Locality:	EVERTON PARK		



PO Box 5021, GCMC QLD 9726 Ph: (07) 5631 8000 mail@bennettandbennett.com.au

Surveying, Town Planning & Spatial Services GOLD COAST | BRISBANE | SUNSHINE COAST | IPSWICH

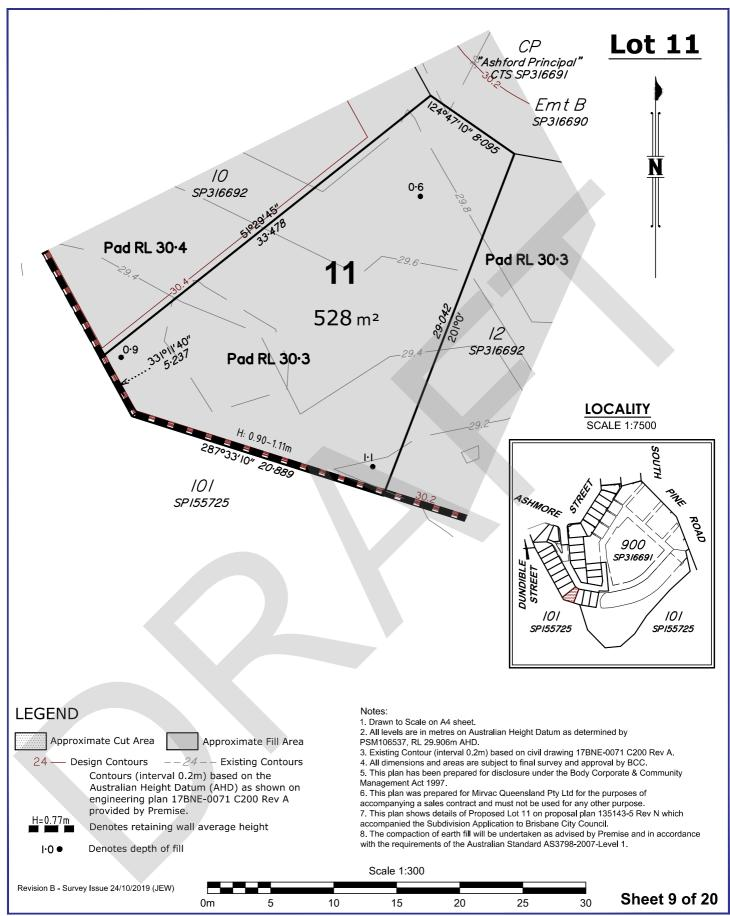
www.bennettandbennett.com.au

on SP316692

Ashmore Street, Everton Park Being Part of Lot 901 on SP316691

This is a disclosure plan, the final plan may be subject to change. The proposed lots have not been defined on site, and B.B.H. Ply Ltd Cadastral Surveyor accepts no responsibility for any amendments to location, areas, or shape that may occur during the development process. This plan has been prepared for the purpose of identifying the approximate location and size of registrable interests, and has been derived from information supplied by others. Lot dimensions may vary up to 1% and lot areas may vary by up to 2.0%. Contours, depths and retaining wall heights may vary by up to 0.5m. Lengths and shapes of retaining walls may vary during construction. This note is an integral part of this plan and no part of the plan may be reproduced without this note.

Comp File:	191518.proje	ct	
Date Created:	10/10/2019	Scale:	1:300
Surveyed By:		Approved:	BWM
Local Gov:	BCC	Prepared By:	DJL
Locality:	EVERTON PARK		



PO Bex 5021, GCMC QLD 9726 Ph: (07) 5631 8000 mail@bennettandbennett.com.au

Surveying, Town Planning & Spatial Services
GOLD COAST | BRISBANE | BUNSHINE COAST | IPSWICH

www.bennettandbennett.com.au

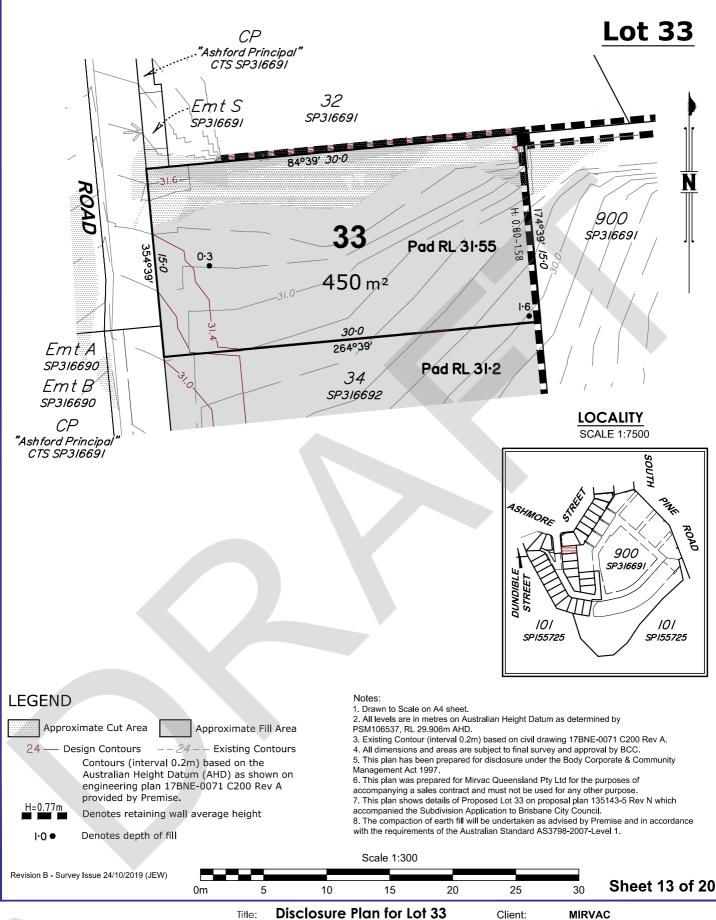
Disclosure Plan for Lot 11 on SP316692

Ashmore Street, Everton Park Being Part of Lot 901 on SP316691

Title:

This is a disclosure plan, the final plan may be subject to change. The proposed lots have not been defined on site, and B.B.H. Ply Ltd Cadastral Surveyor accepts no responsibility for any amendments to location, areas, or shape that may occur during the development process. This plan has been prepared for the purpose of identifying the approximate location and size of registrable interests, and has been derived from information supplied by others. Lot dimensions may vary up to 1% and lot areas may vary by up to 2.0%. Contours, depths and retaining walls may vary during construction. This note is an integral part of this plan and no part of the plan may be reproduced without this note.

Plan No:	191518 00	4 510	
Comp File:	191518.proje	ct	
Date Created:	10/10/2019	Scale:	1:300
Surveyed By:		Approved:	BWM
Local Gov:	BCC	Prepared By:	DJL
Locality:	EVERTON PARK		



PO Box 5021, GCMC QLD 9726 Ph: (07) 5631 8000 mail@bennettandbennett.com.au

Surveying, Town Planning & Spatial Services GOLD COAST | BRISBANE | SUNSHINE COAST | IPSWICH

www.bennettandbennett.com.au

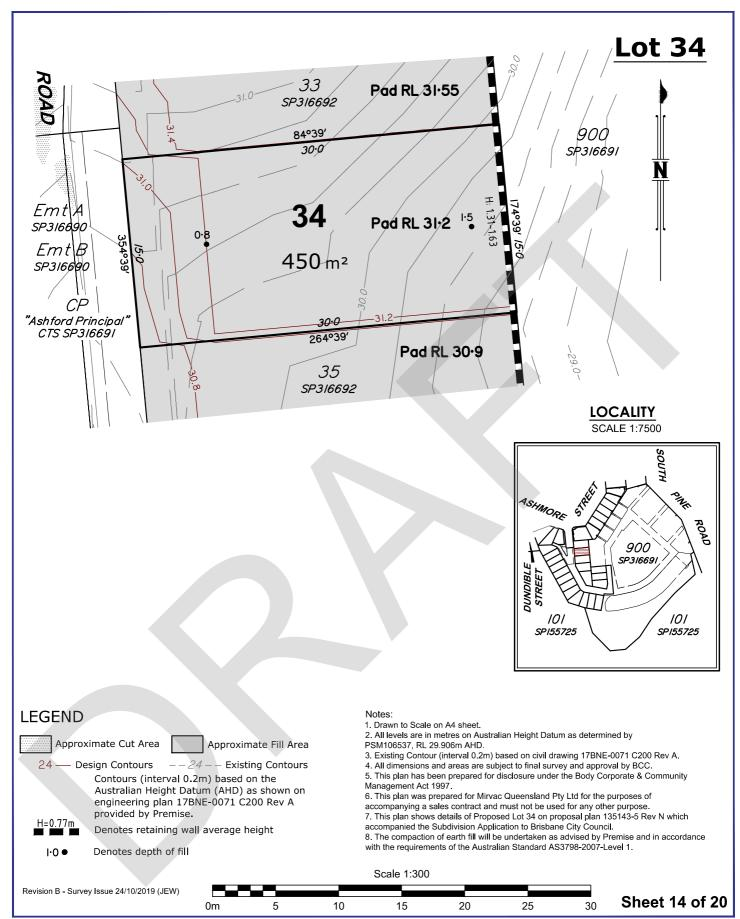
Disclosure Plan for Lot 33 on SP316692

Ashmore Street, Everton Park Being Part of Lot 901 on SP316691

This is a disclosure plan, the final plan may be subject to change. The proposed lots have not been defined on site, and B.B.H. Ply Ltd Cadastral Surveyor accepts no responsibility for any amendments to location, areas, or shape that may occur during the development process. This plan has been prepared for the purpose of identifying the approximate location and size of registrable interests, and has been derived from information supplied by others. Lot dimensions may vary up to 1% and lot areas may vary by up to 2.0%. Contours, depths and retaining wall heights may vary by up to 0.5m. Lengths and shapes of retaining walls may vary during construction. This note is an integral part of this plan and no part of the plan may be reproduced without this note.

MIRVAC

10/10/2019 191518.project	Scale:	1:300
10/10/2019	Scale:	1:300
	0 1	4 000
	Approved:	BWM
BCC	Prepared By:	DJL
EVERTON PARK		
	BCC	BCC Prepared By: Approved:



PO Box 5021, GCMC QLD 9726 Ph: (97) 5631 8000 mail@bennettandbennett.com.au

Surveying, Town Planning & Spatial Services
GOLD COAST | BRISBANE | SUNSHINE COAST | IPSWICH

www.bennettandbennett.com.au

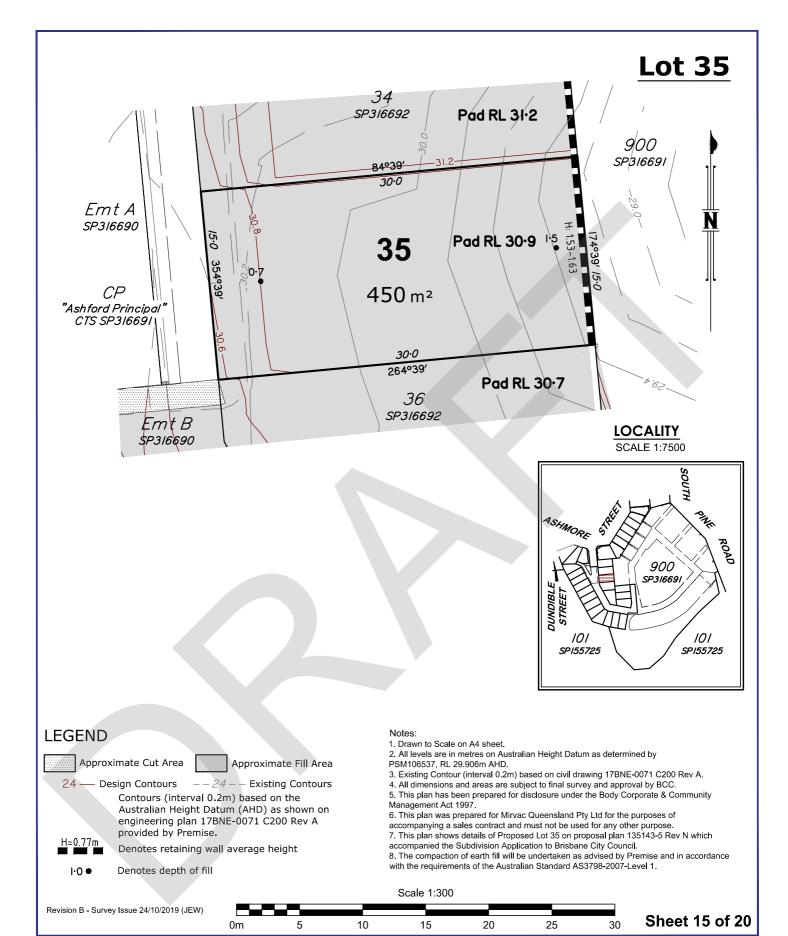
Disclosure Plan for Lot 34 on SP316692

Title:

Ashmore Street, Everton Park Being Part of Lot 901 on SP316691

This is a disclosure plan, the final plan may be subject to change. The proposed lots have not been defined on site, and B.B.H. Pty Ltd Cadastral Surveyor accepts no responsibility for any amendments to location, areas, or shape that may occur during the development process. This plan has been prepared for the purpose of identifying the approximate location and size of registrable interests, and has been derived from information supplied by others. Lot dimensions may vary up to 1% and lot areas may vary by up to 2.0%. Contours, depths and retaining wall heights may vary by up to 0.5m. Lengths and shapes of retaining walls may vary during construction. This note is an integral part of this plan and no part of the plan may be reproduced without this note.

	Scale:	1:300
		1:300
-	Approved:	BWM
CC F	Prepared By:	DJL
EVERTON PARK		
	CC F	CC Prepared By:



PO Bex 5021, GCMC QLD 9728 Ph: (07) 5631 8000 mail@bennettandbennett.com.au

Surveying, Town Planning & Spatial Services
GOLD COAST | BRISBANE | SUNSHINE COAST | IPSWICH

www.bennettandbennett.com.au

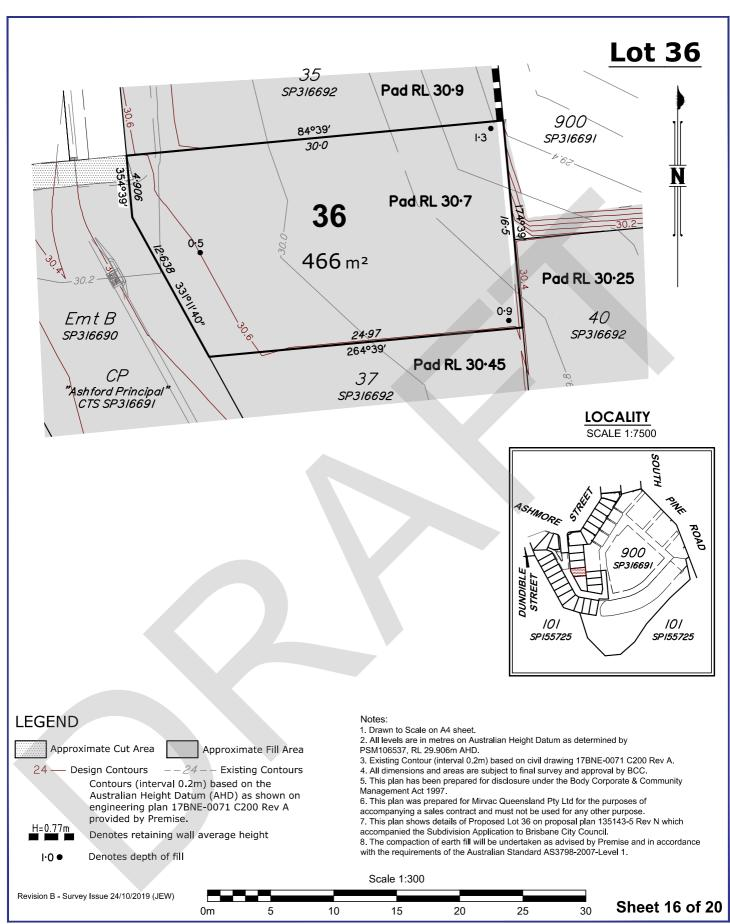
Disclosure Plan for Lot 35 on SP316692

Title:

Ashmore Street, Everton Park Being Part of Lot 901 on SP316691

This is a disclosure plan, the final plan may be subject to change. The proposed lots have not been defined on site, and B.B.H. Ply Ltd Cadastral Surveyor accepts no responsibility for any amendments to location, areas, or shape that may occur during the development process. This plan has been prepared for the purpose of identifying the approximate location and size of registrable interests, and has been derived from information supplied by others. Lot dimensions may vary up to 1% and lot areas may vary by up to 2.0%. Contours, depths and retaining wall heights may vary by up to 0.5m. Lengths and shapes of retaining walls may vary during construction. This note is an integral part of this plan and no part of the plan may be reproduced without this note.

Plan No:	191518 00	N DIG	
Comp File:	191518.proje	ct	
Date Created:	10/10/2019	Scale:	1:300
Surveyed By:		Approved:	BWM
Local Gov:	BCC	Prepared By:	DJL
Locality:	EVERTON PARK		



PO Box 5021, GCMC QLD 9726 Ph: (97) 5631 8000 mail@bennettandbennett.com.au

Surveying, Town Planning & Spatial Services
GOLD COAST | BRISBANE | SUNSHINE COAST | IPSWICH

www.bennettandbennett.com.au

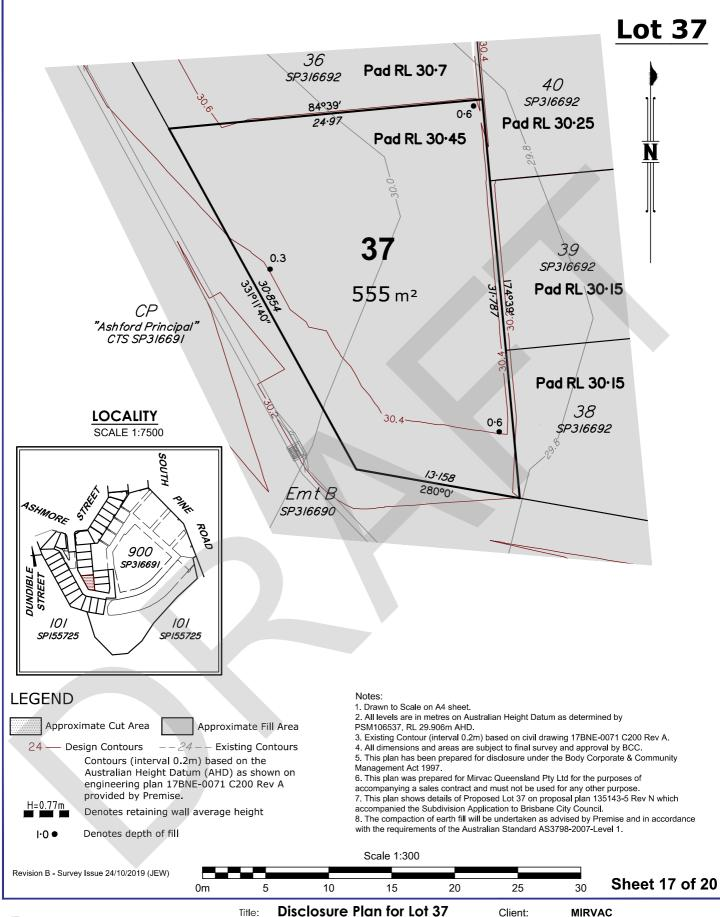
Disclosure Plan for Lot 36 on SP316692

Title:

Ashmore Street, Everton Park Being Part of Lot 901 on SP316691

This is a disclosure plan, the final plan may be subject to change. The proposed lots have not been defined on site, and B.B.H. Pty Ltd Cadastral Surveyor accepts no responsibility for any amendments to location, areas, or shape that may occur during the development process. This plan has been prepared for the purpose of identifying the approximate location and size of registrable interests, and has been derived from information supplied by others. Lot dimensions may vary up to 1% and lot areas may vary by up to 2.0%. Contours, depths and retaining wall heights may vary by up to 0.5m. Lengths and shapes of retaining walls may vary during construction. This note is an integral part of this plan and no part of the plan may be reproduced without this note.

Plan No:	191518 004 DIS		
Comp File:	191518.project		
Date Created:	10/10/2019	Scale:	1:300
Surveyed By:		Approved:	BWM
Local Gov:	BCC	Prepared By:	DJL
Locality:	EVERTON PARK		



PO Box 5021, GCMC QLD 9726 Ph: (07) 5631 8000 mail@bennettandbennett.com.au

Surveying, Town Planning & Spatial Services GOLD COAST | BRISBANE | SUNSHINE COAST | IPSWICH

www.bennettandbennett.com.au

on SP316692

Ashmore Street, Everton Park Being Part of Lot 901 on SP316691

This is a disclosure plan, the final plan may be subject to change. The proposed lots have not been defined on site, and B.B.H. Ply Ltd Cadastral Surveyor accepts no responsibility for any amendments to location, areas, or shape that may occur during the development process. This plan has been prepared for the purpose of identifying the approximate location and size of registrable interests, and has been derived from information supplied by others. Lot dimensions may vary up to 1% and lot areas may vary by up to 2.0%. Contours, depths and retaining wall heights may vary by up to 0.5m. Lengths and shapes of retaining walls may vary during construction. This note is an integral part of this plan and no part of the plan may be reproduced without this note.

191518_004_DIS		
191518.project		
019 Scale: 1:300		
Approved: BWM		
Prepared By: DJL		
EVERTON PARK		
EVERTON PARK		